

### **Copyright Statement**

Phone +61428727364

# TOTAL SHED WORKS

This plan always remains the copyright of designer & shall not be used other than for the project work intended without written authority. No part may be produced by any other exclusive right be exercised without permission legal enforcement will be taken on copyright infringement.

#### Disclaimer

This is not an official document, and may not comply with current laws or industry standards. You should make your own enquiries and seek independent advice from relevant industry professionals before acting or relying on the contents of this document.

**Property Details** 

mudgee@theshedcompany.com.au

Generated by Kerry Lincoln

57 Rifle Range Rd, Mudgee, NSW 2850, Australia Lot/DP: 1/-/DP1098314

ALL DIMENSIONS ARE IN METRES. DO NOT SCALE FROM PLANS.

# Notes



# KL 20/10/22 1:18 pm

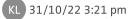
Proposed shed stormwater to be directed to contour on southern end of shed and directed to natural waterway

7L



KL 31/10/22 3:19 pm Contour bank





Site has previously been levelled and used as horse arena

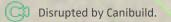


Signature

Sheet Name Site Plan	Sheet no. 1	Lic no. 181671C	Job no.
Design Condon TMUD223017 16m x 10m			<b>Scal</b> e 1:2000 @A3
1 <sup>st</sup> version date: 29/08/2022		Current version date: 31/10/2022	Version # 4

# Site Calculations

SITE AREA	30,596.84m <sup>2</sup>
EXISTING FLOOR AREA	393.70m <sup>2</sup>
PROPOSED AREA	160.00m <sup>2</sup>





Copyright Statement

avid Condon C

Client Email

Client Phone 0428727364

Signature

4

1

10m

\_\_\_\_ Client Name

3

16m

**Client Email** 

Phone +61428727364



This plan always remains the copyright of designer & shall not be used other than for the project work intended without written authority. No part may be produced by any other exclusive right be exercised without permission legal enforcement will be taken on copyright infringement.

20.00 m

# Disclaimer

This is not an official document, and may not comply with current laws or industry standards. You should make your own enquiries and seek independent advice from relevant industry professionals before acting or relying on the contents of this document.


Property Details 57 Rifle Range Rd, Mudgee, NSW 2850, Australia

Generated by Kerry Lincoln

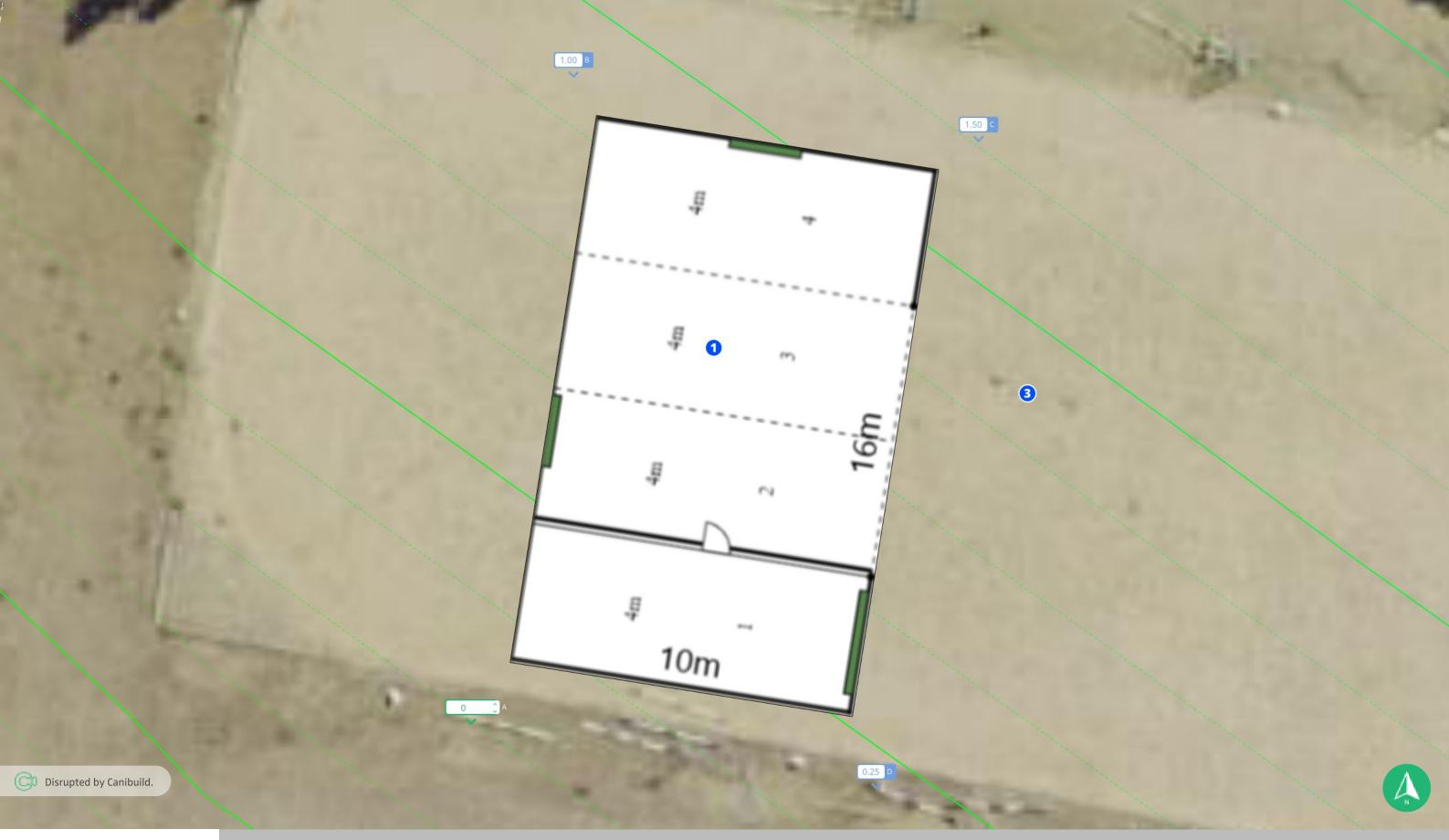
Lot/DP: 1/-/DP1098314


mudgee@theshedcompany.com.au

ALL DIMENSIONS ARE IN METRES. DO NOT SCALE FROM PLANS.



**Client Phone** Signature Sheet no. Lic no. Job no. Sheet Name Site Plan 2 181671C Design Scale Condon TMUD223017 16m x 10m 1:2000 @A3 Current version date: Version # 1 st version date: 31/10/2022 29/08/2022 4





Copyright Statement

Disclaimer

Client Email

Client Phone 0428727364

This plan always remains the copyright of designer & shall not be used other than for the project work intended without written authority. No part may be

produced by any other exclusive right be exercised without permission legal enforcement will be taken on copyright infringement.

Signature

\_\_\_\_ Client Name

Client Email

Phone +61428727364

TOTAL SHED WORKS

This is not an official document, and may not comply with current laws or industry standards. You should make your own enquiries and seek independent advice from relevant industry professionals before acting or relying on the contents of this document.

Property Details

Generated by Kerry Lincoln

mudgee@theshedcompany.com.au

57 Rifle Range Rd, Mudgee, NSW 2850, Australia Lot/DP: 1/-/DP1098314

ALL DIMENSIONS ARE IN METRES. DO NOT SCALE FROM PLANS.

**Client Phone** Signature Sheet no. Lic no. Job no. Sheet Name Site Plan 3 181671C Scale Design Condon TMUD223017 16m x 10m 1:100 @A3 Current version date: Version # 1 st version date: 31/10/2022 29/08/2022 4